MYTHS, REALITIES AND TRENDS OF COMPUTER MODELING OF OPEN-OCEAN FISH AQUACULTURE



World Aquaculture Society February 2013 Nashville Open Ocean Aquaculture Session

Jack Rensel, Dale Kiefer, Frank O'Brien

System Science Applications & University of Southern California

Disclaimer, we are not promoting net pens at shown locations. For demonstration purposes. Nor are any results other than tentative, subject to appropriate study.



Myth No. 1"Aquaculture modeling is very expensive"

- Model development: Yes
 Model application: Not Necessarily, esp. for open ocean!
 Permitting costs: Yes, orders of magnitude more in U.S. & Canada
- Oceanic far-field circulation models:

 availability & reliability

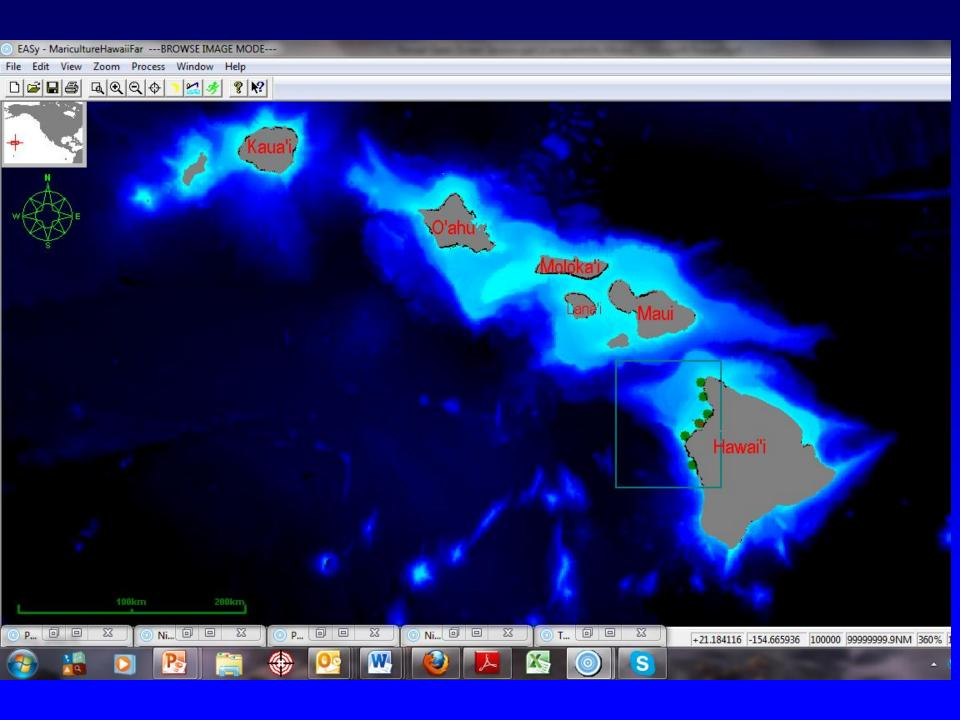
 Inshore circulation models by definition more expensive
- Open Ocean: Ecoregion approach to minimize modeling costs
 - Cost savings of calibrating background conditions, fish species performance & waste production and foodweb response
- Costs of not using GIS and models for siting & permitting
 - Expensive compared to what? Permit litigation.
- Governments' role: performance standards & carrying capacity management as we take baby steps out to the true open ocean
- "Open Ocean" ≠ coastal shelf, not the 'wild blue yonder' yet!

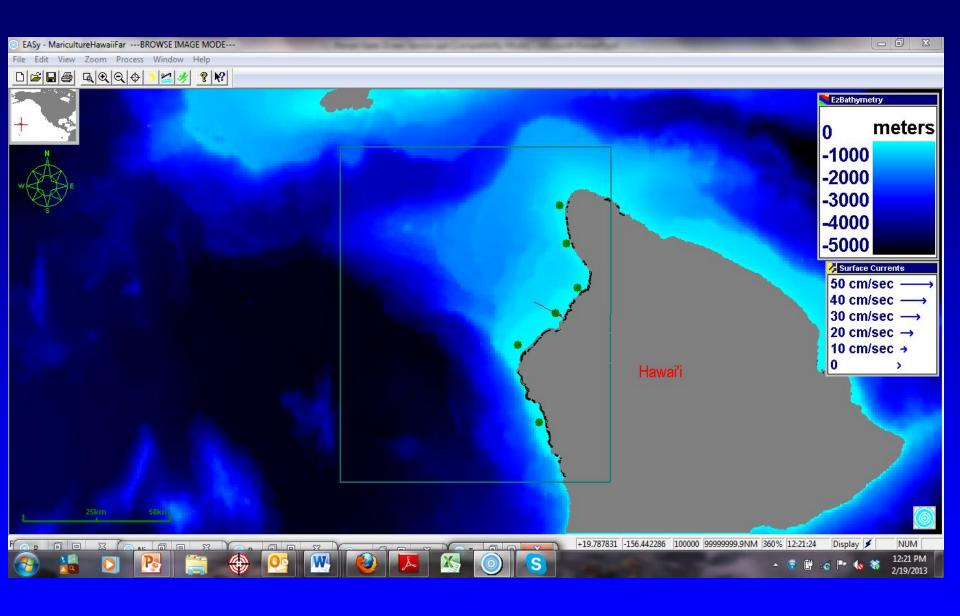
U.S. Integrated Ocean Observation System (IOOS)+ EcoRegion Biological Models

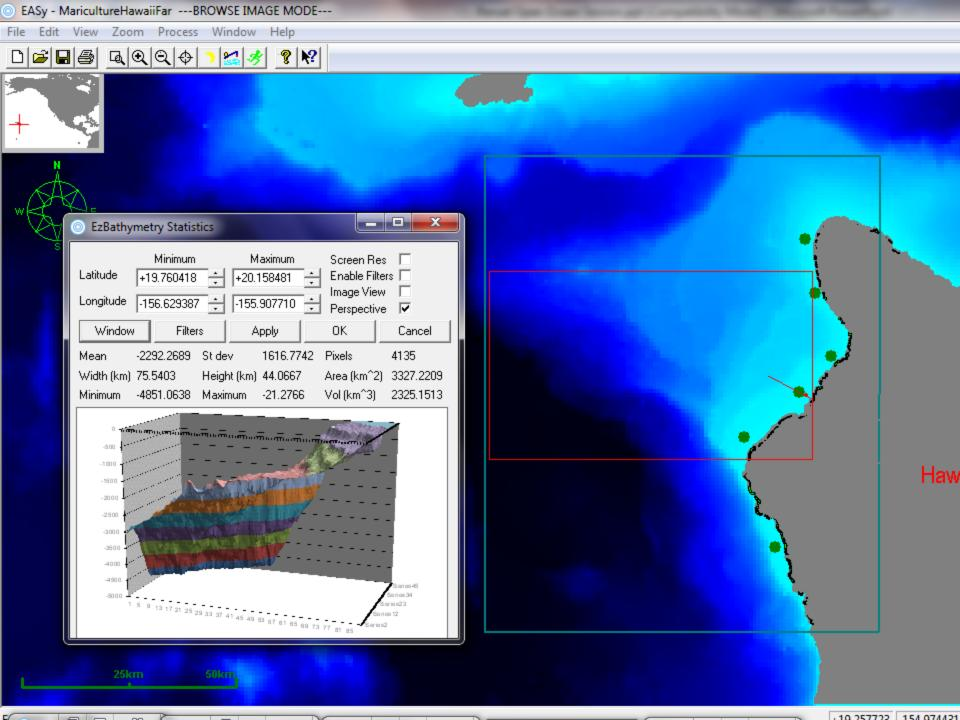


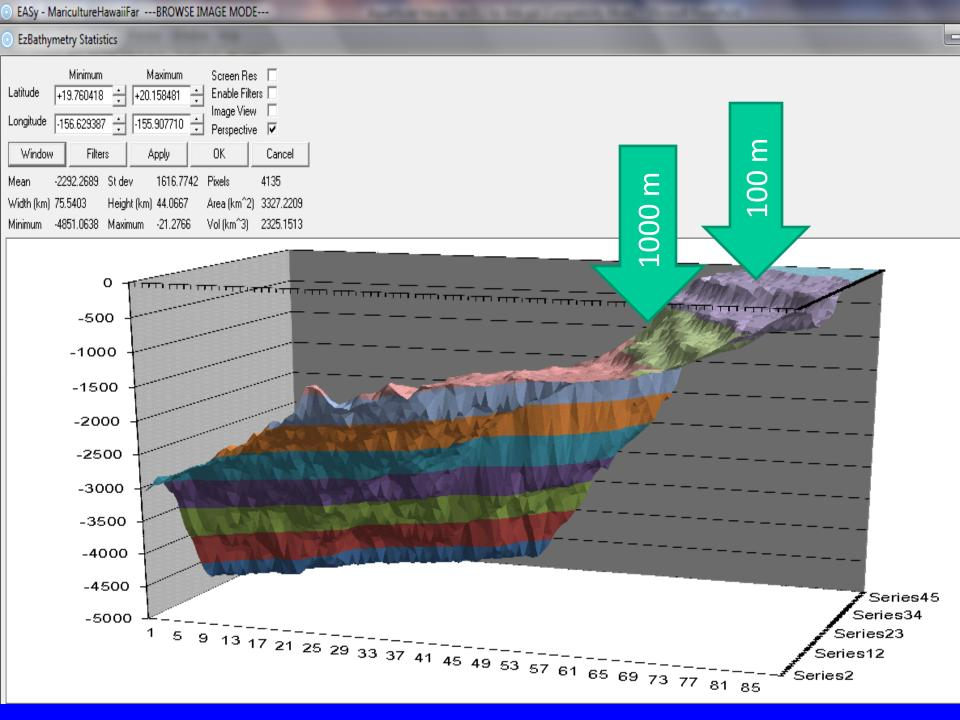
Aquaculture Models (Biophysical Coupling)

But every regions uses different models or construction!

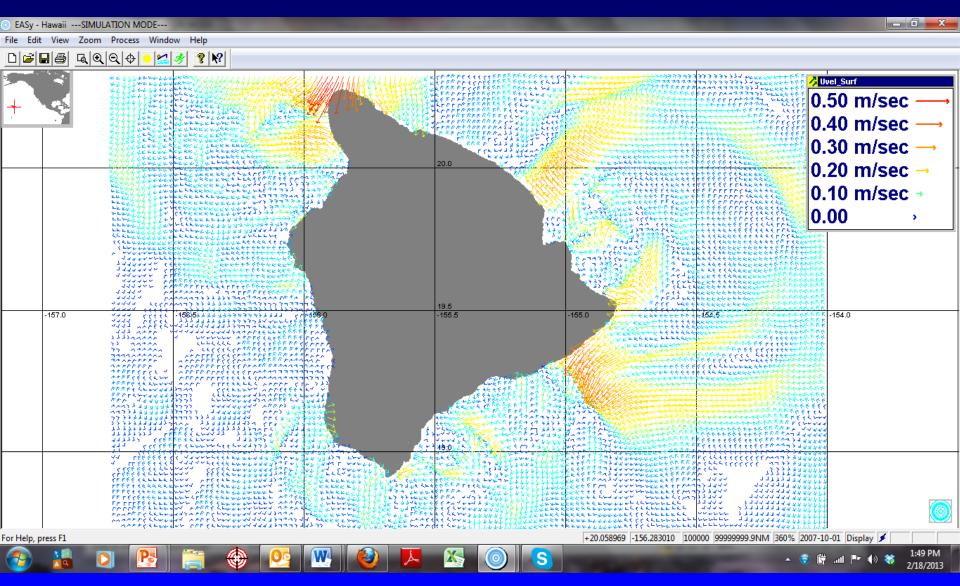




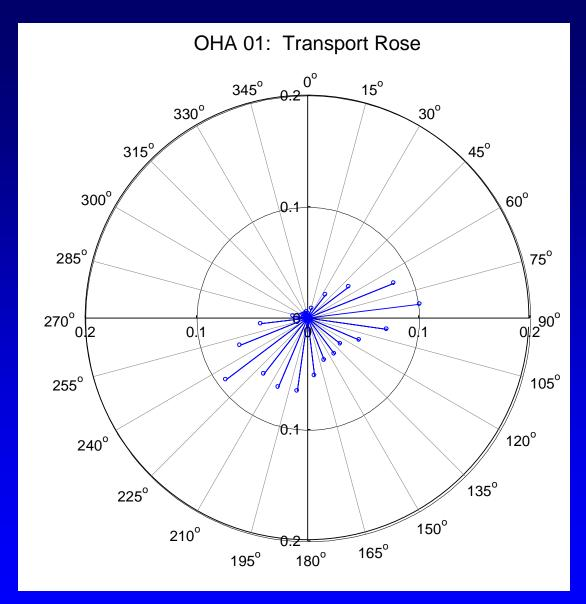




ROMS Model Circulation



Ocean Circulation Data: PACIOOS



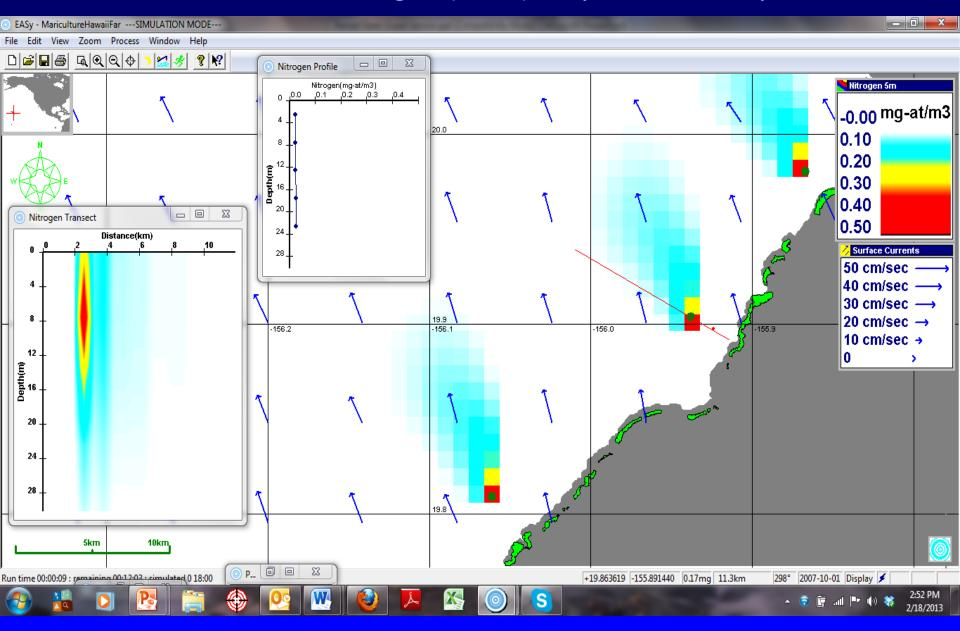
Puerto Rico Open Ocean Current Variability

Year One Year Two

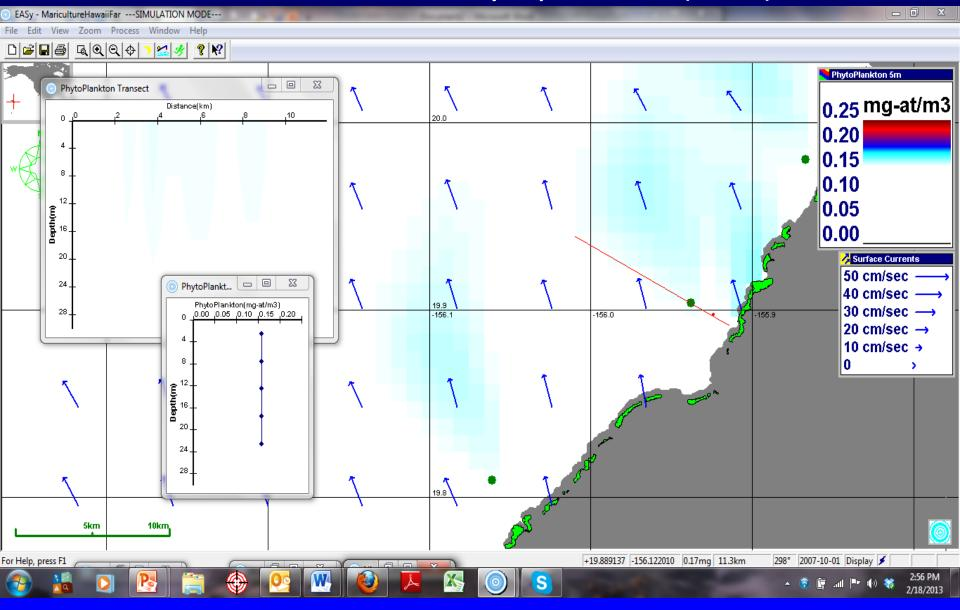
Myth No. 2 "Models for open ocean fish farm are not needed"

- > Will water currents be suitable for optimum growth?
- Optimum range of current velocity issues:
- Predictable inshore, less so coastal & open oceans (calm/gyres)
- D.O. delivery to pens normally sufficient for commercial densities?
- Regulators' uncertainty & accountability: Benthic effect over deep: minimal, more likely beneficial! But......
- multiple fish farms pelagic to nearshore cumulative effects?
- not truly "open ocean", in oceanography "coastal shelf"
- eutrophication, HABs, habitat degradation common worldwide
- Choice to enhance pelagic OO productivity or have cumulative effect nearshore and littoral
- Hawaii and Pacific Islands: potential for optimum citing

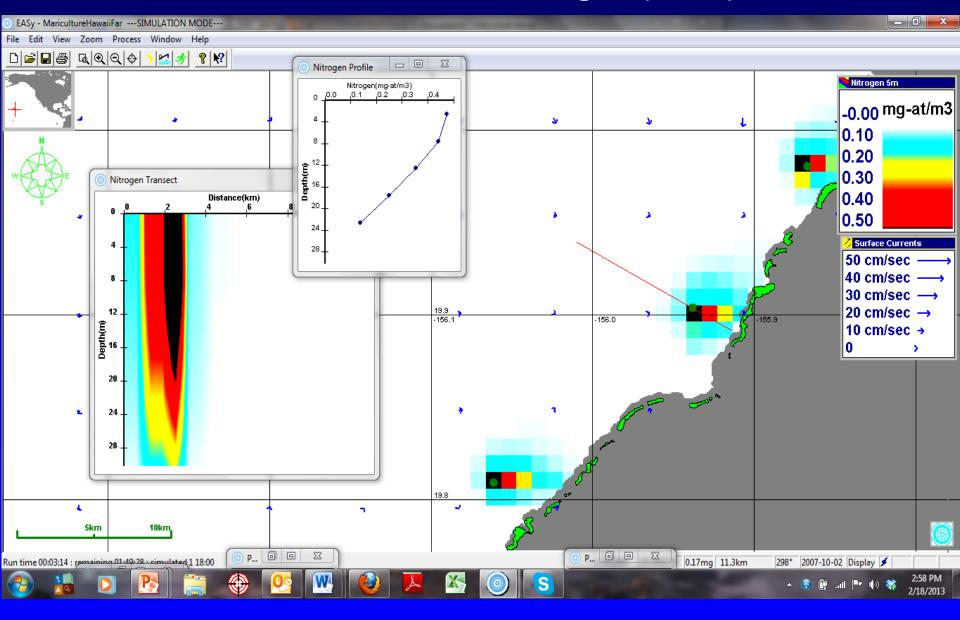
Offshore Flow: Nitrogen (DIN+). AquaModel Snapshot



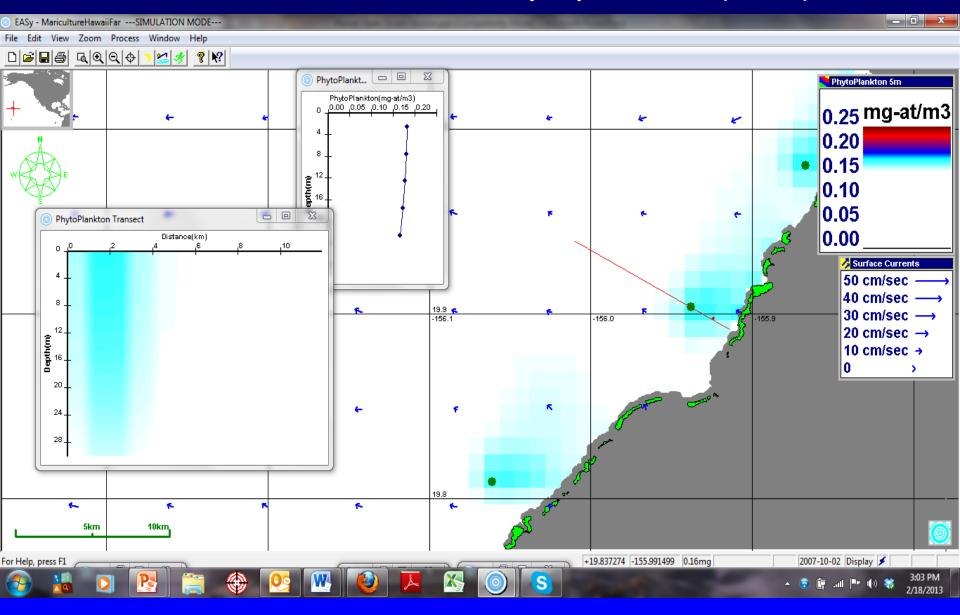
Offshore Flow: Phytoplankton (chl a)



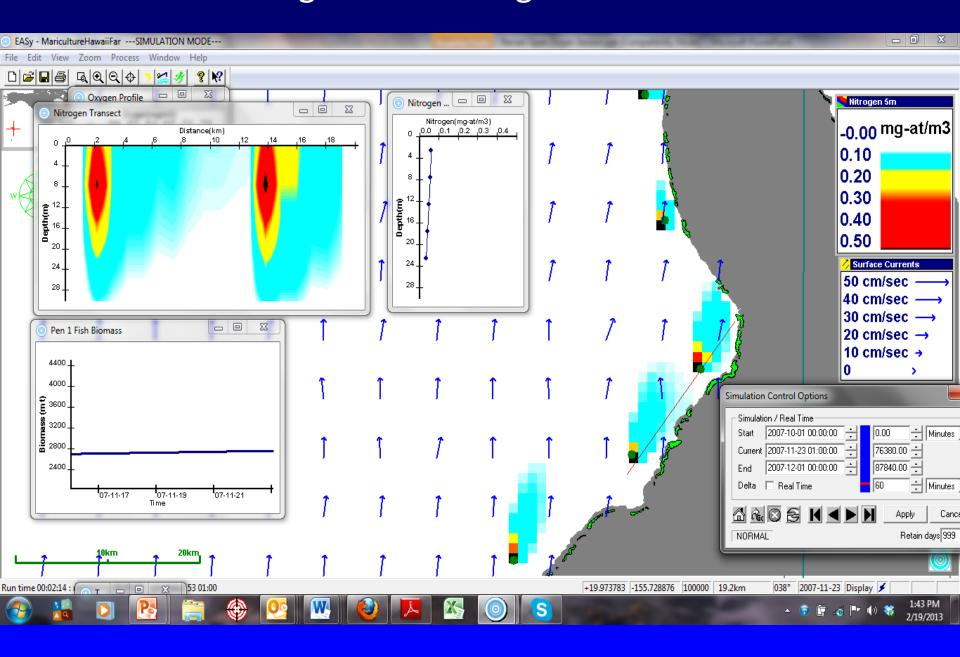
Onshore/weak Flow: Nitrogen (DIN+)

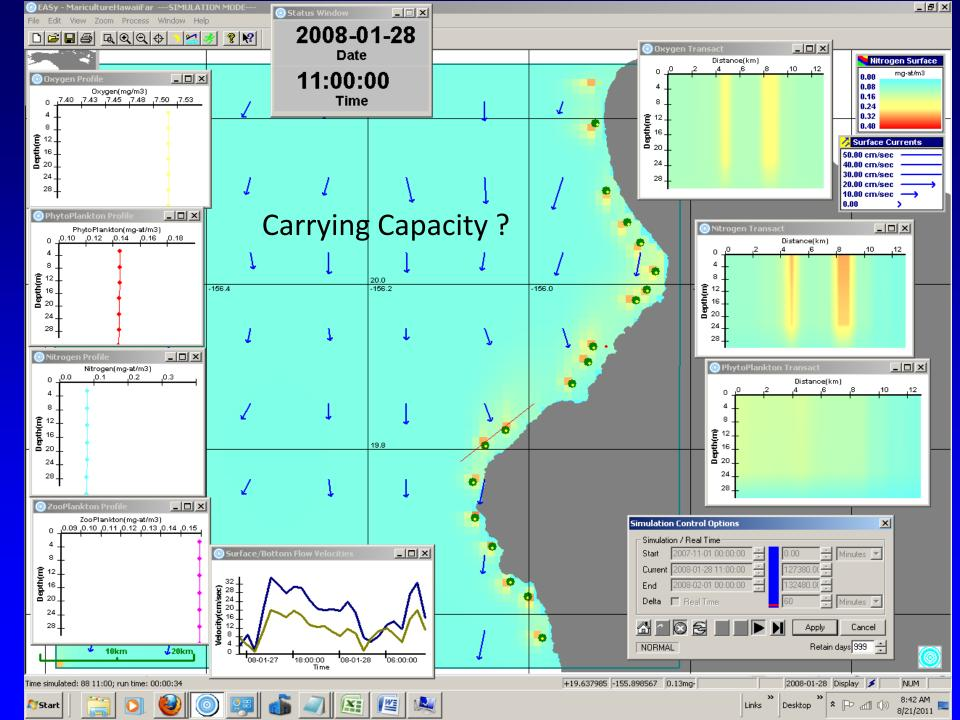


Onshore/weak Flow: Phytoplankton (chl a)

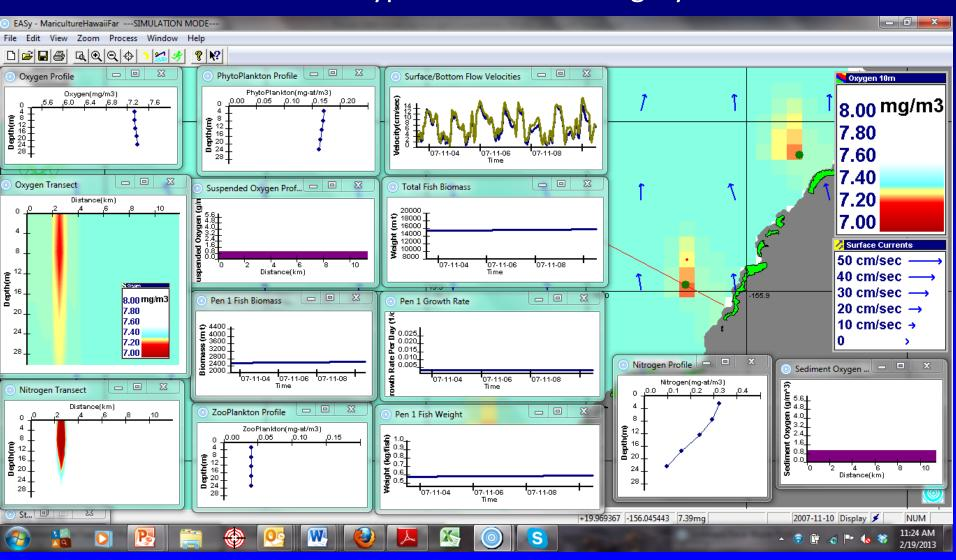


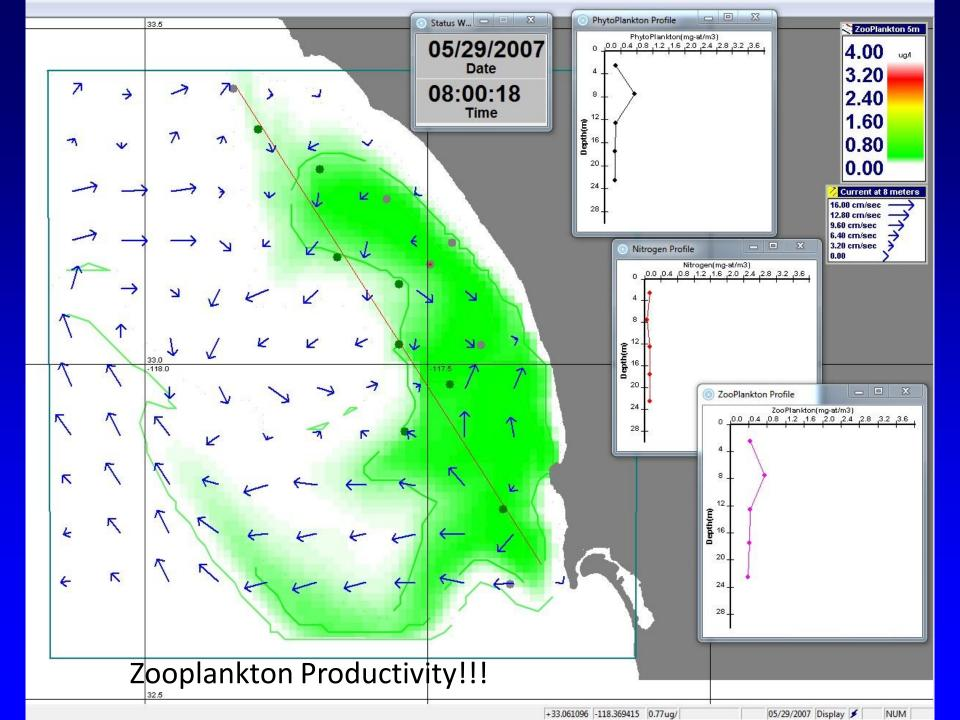
Farms Interacting or influencing littoral corals? Or Not!





Quantitative Analysis 50+ parameters, 20+ tools. 300+ types of satellite imagery





One More Popular Myth

- "Circulation Models of Ocean Currents are inaccurate":
 - For near field, single farm- benthic effects: Often YES
 One solution: nest high resolution ROMS in normal ROMS
 AquaModel can test far field vs. current meter results
 within the grid at one farm location
 - For far field & multiple farms open ocean simulations:
 Degree of accuracy not as critical due to large distances,
 less bathymetric forcing vs. nearshore.
 More important to have long period of simulation to
 capture extremes of conditions than to be 100% spot on at all times.



But for now, before and if into the wild blue yonder,

← this is what we want to avoid!

What we can protect with proper tools & planning while enhancing the true offshore & oligotrophic pelagic zone!!



Photos: Hawaii DAR

Funding

NOAA Sea Grant Program
USDA SBIR Program
NOAA Marine Aquaculture Initiative Program

Collaborators

Pacific Islands Ocean Observation System David Fredriksson, U.S. Naval Academy Jim Irish, Woods Hole Oceanographic Institution NOAA NWFSC Staff Seattle & Mike Rust NOAA National Ocean Service Beaufort N.C. Hukilau Foods, Hawai'i Hubbs Seaworld Research Institute, San Diego American Gold Seafoods / Icicle Seafoods Seattle David Fraser, Ocean Harvest Inc. Puerto Rico Don Anderson, Woods Hole Oceanographic Institution University of Washington, School of Oceanography United Arab Emirates, Ministry of Environment & Water













Google: AquaModel or go to WWW.AquaModel.org